ESPON AESOP Roundtable Coastal Planning in the North: New Governance and Planning Spaces 7 September 2021



Inspire Policy Making with Territorial Evidence

REFLECTIONS ON COASTAL GOVERNANCE AND PLANNING SYSTEMS: FINDINGS FROM THE ESPON COMPASS PROJECT

Vincent Nadin

Professor Emeritus Spatial Planning and Strategy Department of Urbanism TU Delft, the Netherlands V.Nadin@tudelft.nl



Roundtable Brief


'The main question .. is to seek out pathways for better integration and coordination of the variety of key issues at stake in coastal areas ...'

Collaboration, cooperation & integration – or 'cross-fertilisation' vertically across scales

horizontally across sectors geographically across boundaries

Engagement

stakeholders citizens, communities investors



1992 UN Agenda 21 – need for integrated policy making for coastal zone – '...includes cooperation and coordination between the multitude of government departments, ministries and agencies...'

1993 OECD ICZM case studies ... and more...

Back in the 2000s in England there were at least 80 acts of Parliament & 240 government departments & agencies dealing with just the coastal zone (Cullingworth and Nadin 2006)

[same for land of course!]

Not surprising that policies collide and clash – and rarely combine What progress are we making? Let us not underestimate the task

Sea off Shetland Islands, UK, VN, 2016



2018 ESPON Compass

Analysis of 32 ESPON countries + overview for 7 additional countries

To understand changes in spatial planning systems since 2000, especially contribution to placebased policy coordination.

2021 'Dialogue Policy Brief

To find practical steps that can be taken to strengthen cross-fertilisation between Cohesion Policy, other sectoral policies and spatial planning for their mutual benefit.

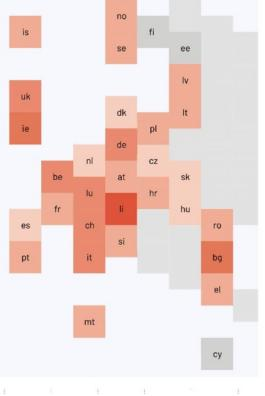


How good are we at joining up?

The view of 72 invited experts from 29 countries is that performance is not good.

Most joining up or 'cross-fertilisation' is no more than **information sharing**.





A few anomalous findings

Source: ESPON Compass Dialogue questionnaire, 2021

How good are we at joining up?

reported trends in the performance of spatial planning and territorial governance in

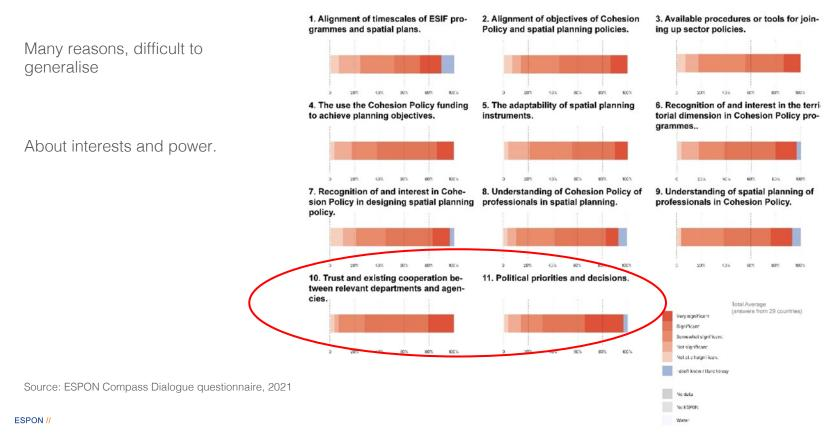
integrating sectoral policies 2000-16

	1	2	3	4	5	6	7	8	9	10	11	12	13	14	15	16	17	18	19	20	21	22	23	24	25	26	27	28	29	30	31	32
Ensure Integration																																
Coordination leading to adjustment																																
Cooperation with adjustment																																
Provide information resources																																
No integration																																

Experts report that in most countries there was a general increase in attention to policy integration during the period 2000-2016, especially from (i)simple *exchange of information* to *cooperation on, or coordination of sectoral policies*

Source: Nadin et al. 2018, and 2020

Why do we find it so difficult to join-up - coordinate, collaborate & integrate?



Seven practical steps to enhancing cross-fertilisation

Build capacity

spatial planning for sector policies

Sector policies for spatial development

Map joint working

Understand different positions

Evaluate complementarity of actions

Consult on impacts of sector policies.

the second se

Source: Input to Policy Brief Cross-fertilisation, 2021

Holy Island from Isle of Arran, Scotland, VN 2021



Is this possible at all?

Difficult but can be done

Evaluate performance

Short-term

Why has this not been done? Cooperate voluntarily

Harmonise Language/terms Territorial units datasets

> Obligations, incentives & sanctions

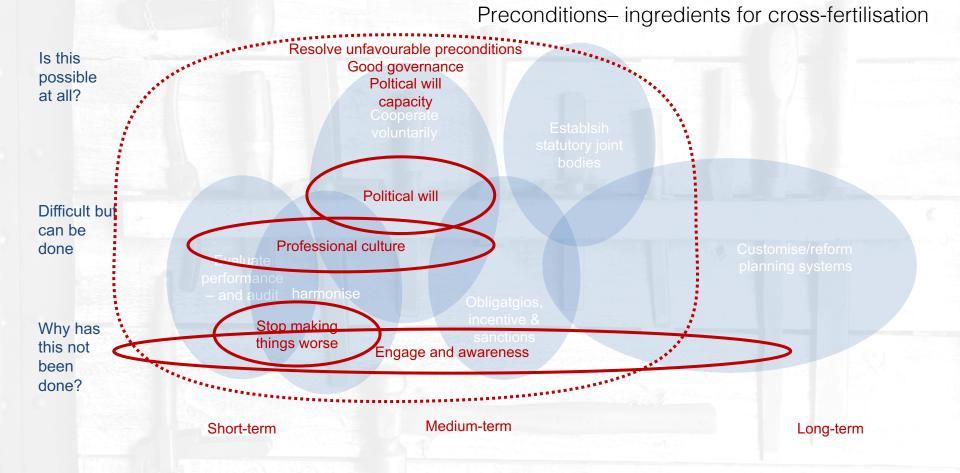
> > Medium-term

Seven sets of actions for cross-fertilisation

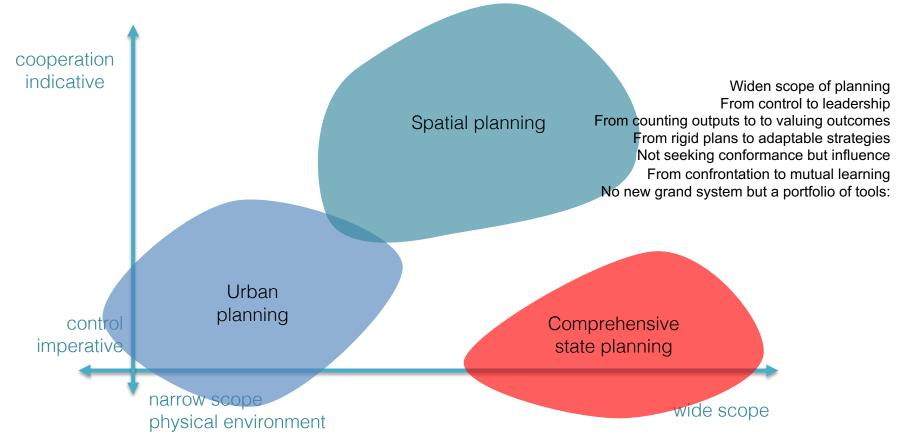
Set up statutory joint bodies

Customise/reform planning systems

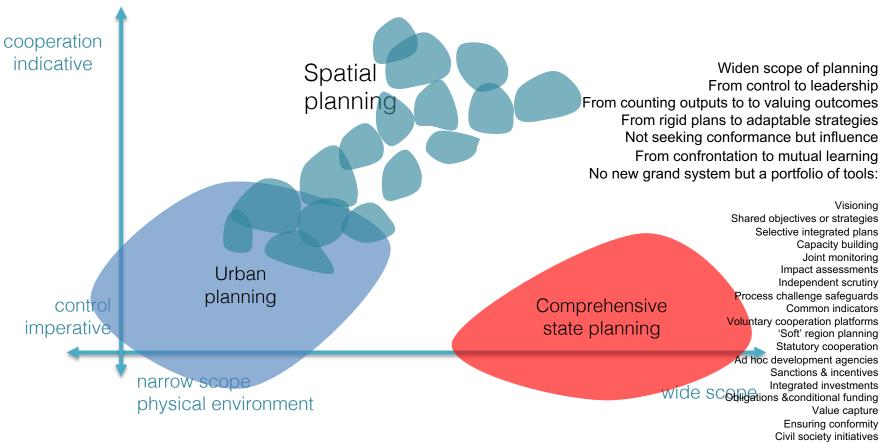
Long-term



Reforming planning tools



Reforming planning system - not bolting on more 'systems'



Sharing common data sources

ESPON AESOP Roundtable Coastal Planning in the North: New Governance and Planning Spaces 7 September 2021



Inspire Policy Making with Territorial Evidence

REFLECTIONS ON COASTAL GOVERNANCE AND PLANNING SYSTEMS: FINDINGS FROM THE ESPON COMPASS PROJECT

Vincent Nadin

Professor Emeritus Spatial Planning and Strategy Department of Urbanism TU Delft, the Netherlands V.Nadin@tudelft.nl

